CYCLE JOURNEYS ON GLASGOW'S CITY WAYS

We looked at usage of two recently developed cycle routes, known as City Ways, which provide segregated access for cyclists from different parts of the city centre.

The **West City Way** provides a route from Kelvingrove Park to Central Station, using the Anderston-Argyle Street Bridge



cycle journeys were made on this route between August 2014 and July 2016




The South West City Way


links Pollokshields to the Tradeston (or Squiggly) Bridge over the River Clyde



cycle journeys were made on this route between early March to late September 2016.


An average of journeys per day





More journeys take place during the week than at the weekend

Highest use is during peak commuting times:
Between 7am and 9am in the morning and 4pm and 6pm in the afternoon



Weather conditions have an impact - higher temperatures and sunny conditions increase numbers of cyclists

But rain and high wind speeds decrease numbers of cyclists on the City Ways.

